

Parish: Frithville, New Leake, Sibsey, Stickney

Title: Land in the parishes of Sibsey, Frithville, Stickney & New Leake

Reference number: CA/7/1/460

### HIGHWAYS ACT 1980, SECTION 31 (6) - DEPOSITED MAPS, HIGHWAYS STATEMENT AND **HIGHWAYS DECLARATIONS**

Date of deposit of map and highways statement 20.07.2018

Depositor's name and

address

Mr R J Brown, Portland Estate Office, Cavendish House, Welbeck, Worksop,

Nottinghamshire, S80 3LL

Dates of deposit of highways declarations and names and

addresses of depositors

(1) 26.07.2018: Mr R J Brown, Portland Estate Office, Cavendish House,

Welbeck, Worksop, Nottinghamshire, S80 3LL

Date deposit expires: 19.07.2038

#### **GEOGRAPHIC LOCATION**

**Grid Reference:** TF332 528. TF360 546

Address and postcode of buildings on the deposited land

Bishops Farm Cottages & Bishops Farm Lodge, Northlands, Sibsev, PE22

0UF; Coleman House, Stuant Road, Frithville, PE22 7ED

**District** East Lindsey

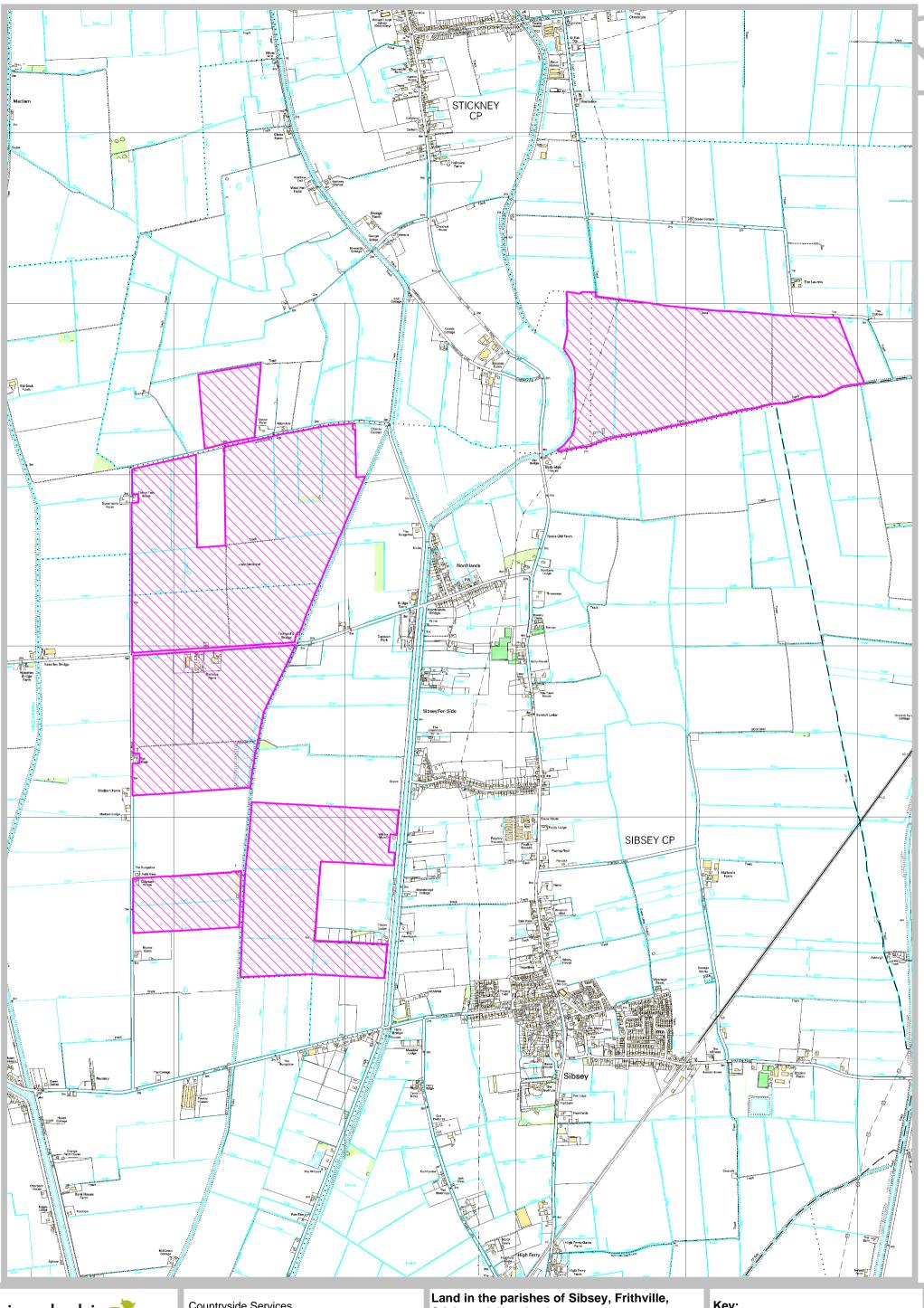
Nearest city or town **Boston** 

#### **ENQUIRIES ABOUT THE REGISTER OR DEPOSITS**

Enquiries concerning the register or the deposits lodged with the County Council should be made to the Definitive Map Officer at Lincolnshire County Council's Countryside Services Section by email to countryside access@lincolnshire.gov.uk or by telephone on 01522 782070.

#### INFORMATION ABOUT THE REGISTER OF DEPOSITS

The County Council is required by law to keep and maintain a register of highways statements and highways declarations deposited under section 31 (6) of the Highways Act 1980 and landowner statements deposited under section 15A (1) of the Commons Act 2006. The register is available for public inspection on its website and in a paper copy format, together with copies of the deposited documents. Details, including names, addresses and the location of land relating to an application, which may be considered to be personal information, will therefore be in the public domain. This requirement overrides any entitlement a depositor and landowner may otherwise have under the Data Protection Act 1998 to prevent the publication of such information.





Countryside Services RA Wills, Executive Director for Environment & Economy, County Offices, Newland, Lincoln, LN1 1YL.

Stickney & New Leake

Ref: CA/7/1/460 Grid Ref: TF332 528, TF360 546 Scale: approx. 1:20,000 Key:

Deposited land under the Highways Act 1980, Section 31(6)

10. 'Appropriate authority' means (a) in relation to a map or statement deposited or declaration lodged under section 31(6) of that Act, an appropriate council (as defined in section 31(7) of the Highways Act 1980); and (b) in relation to a statement and map deposited under section 15A(1) of the 2006 Act, a commons registration authority (defined in section 4 of the Commons Act 2006 and section 2 of the Commons Registration Act 1965). In practice, the appropriate council and commons registration authority will usually be the same body.

# PART A: Information relating to the applicant and land to which the application relates

(all applicants must complete this Part)
1. Name of appropriate authority to which the application is addressed: Lincolnshire County Council
2. Name and full address (including postcode) of applicant: Robin James Brown Portland Estate Office Cavendish House Welbeck Worksop Nottinghamshire S80 3LL
3. Status of applicant (tick relevant box or boxes):
I am  (a) ☐ the owner of the land(s) described in paragraph 4.  (b) ☑ making this application and the statement it contains on behalf of The Harley Foundation who is the owner of the land(s) described in paragraph 4 and in my capacity as the Managing Agent.  4. Insert description of the land(s) to which the application relates (including full address and postcode): Land in the parishes of Sibsey, Frithville, Stickney and New Leake.  5. Ordnance Survey six-figure grid reference(s) of a point within the area of land(s) to which the application relates (if known): NGR 533290, 353328.  6. This deposit comprises the following highways statement Part B:
PART B: Statement under section 31(6) of the Highways Act 1980
The Harley Foundation is the owner of the land described in paragraph 4 of Part A of this form and shown edged red on the map accompanying this statement. No ways over the land shown edged red on the

accompanying map have been dedicated as highways.

## PART E: Additional information relevant to the application (insert any additional information relevant to the application)

## PART F: Statement of Truth (all applicants must complete this Part)

WARNING: If you dishonestly enter information or make a statement that you know is, or might be, untrue or misleading, and intend by doing so to make a gain for yourself or another person, or to cause loss or the risk of loss to another person, you may commit the offence of fraud under section 1 of the Fraud Act 2006, the maximum penalty for which is 10 years' imprisonment or an unlimited fine, or both.

#### I BELIEVE THAT THE FACTS AND MATTERS CONTAINED IN THIS FORM ARE TRUE

Signature (of the person making the statement of truth):

Print full name: Robin James Brown

Date: 19/07/2018

You should keep a copy of the completed form

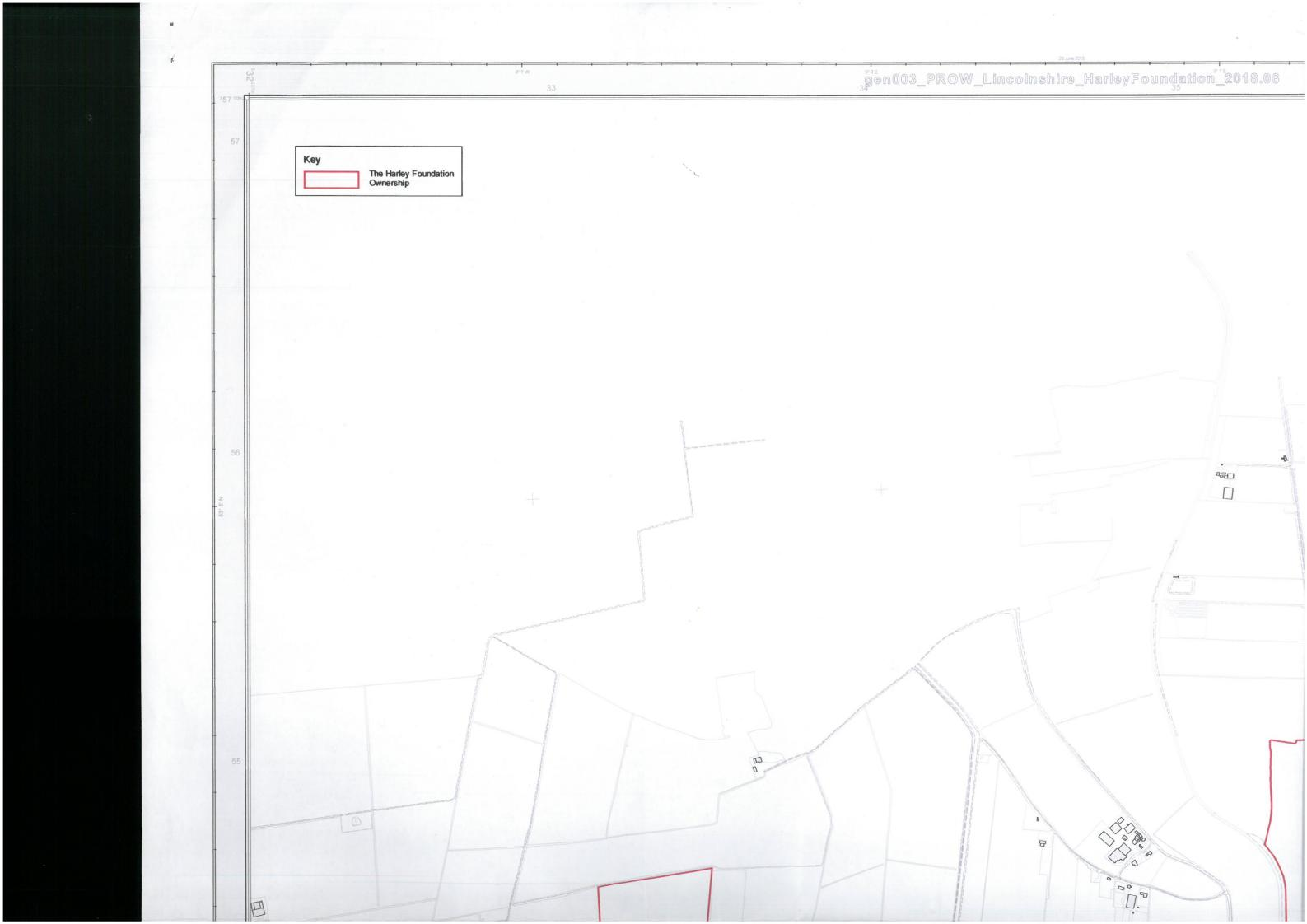
#### Data Protection Act 1998 - Fair Processing Notice

The purpose of this Fair Processing Notice is to inform you of the use that will be made of your personal data, as required by the Data Protection Act 1998.

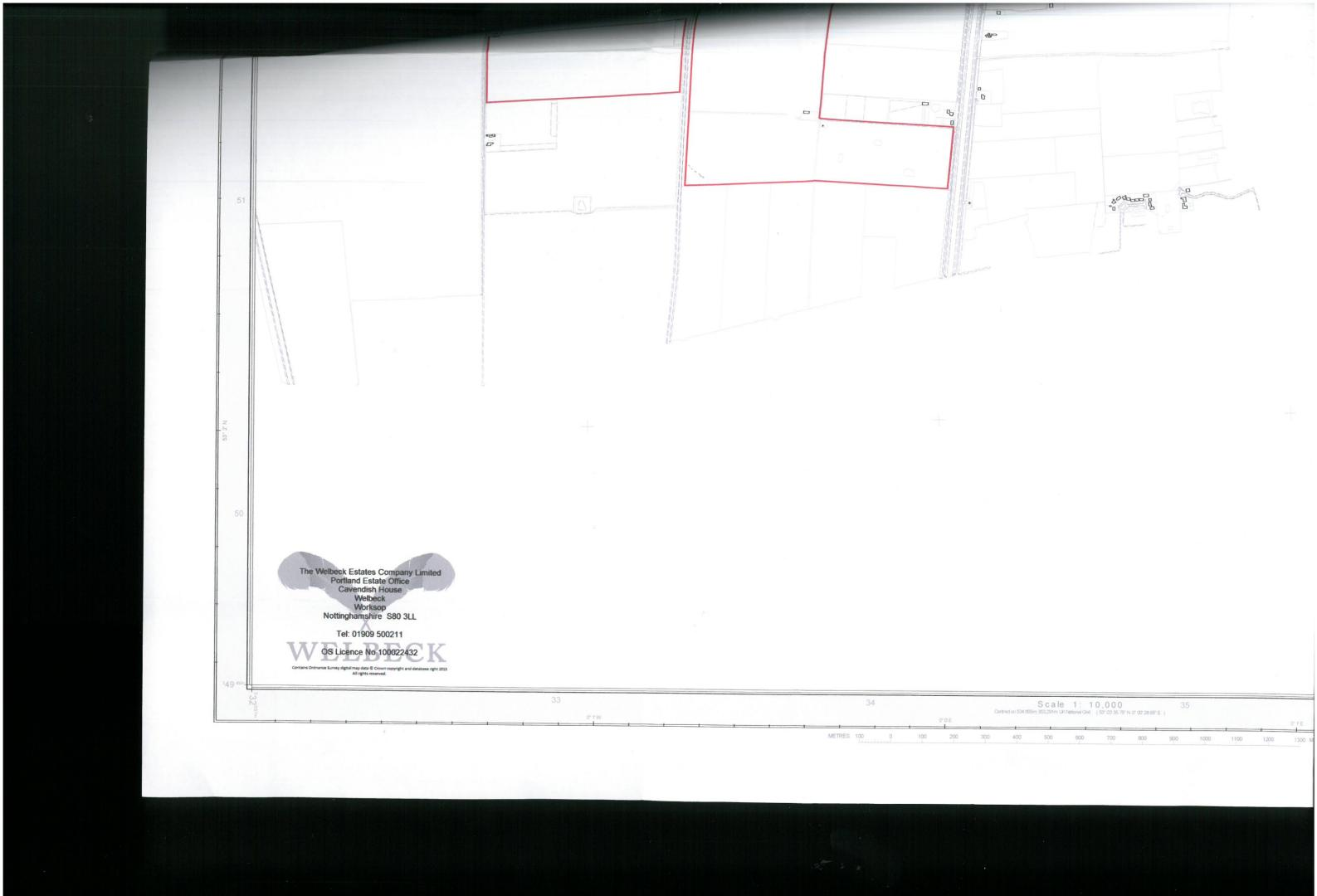
The appropriate authority (see explanation of definition in above guidance notes) in England is the data controller in respect of any personal data that you provide when you complete this form.

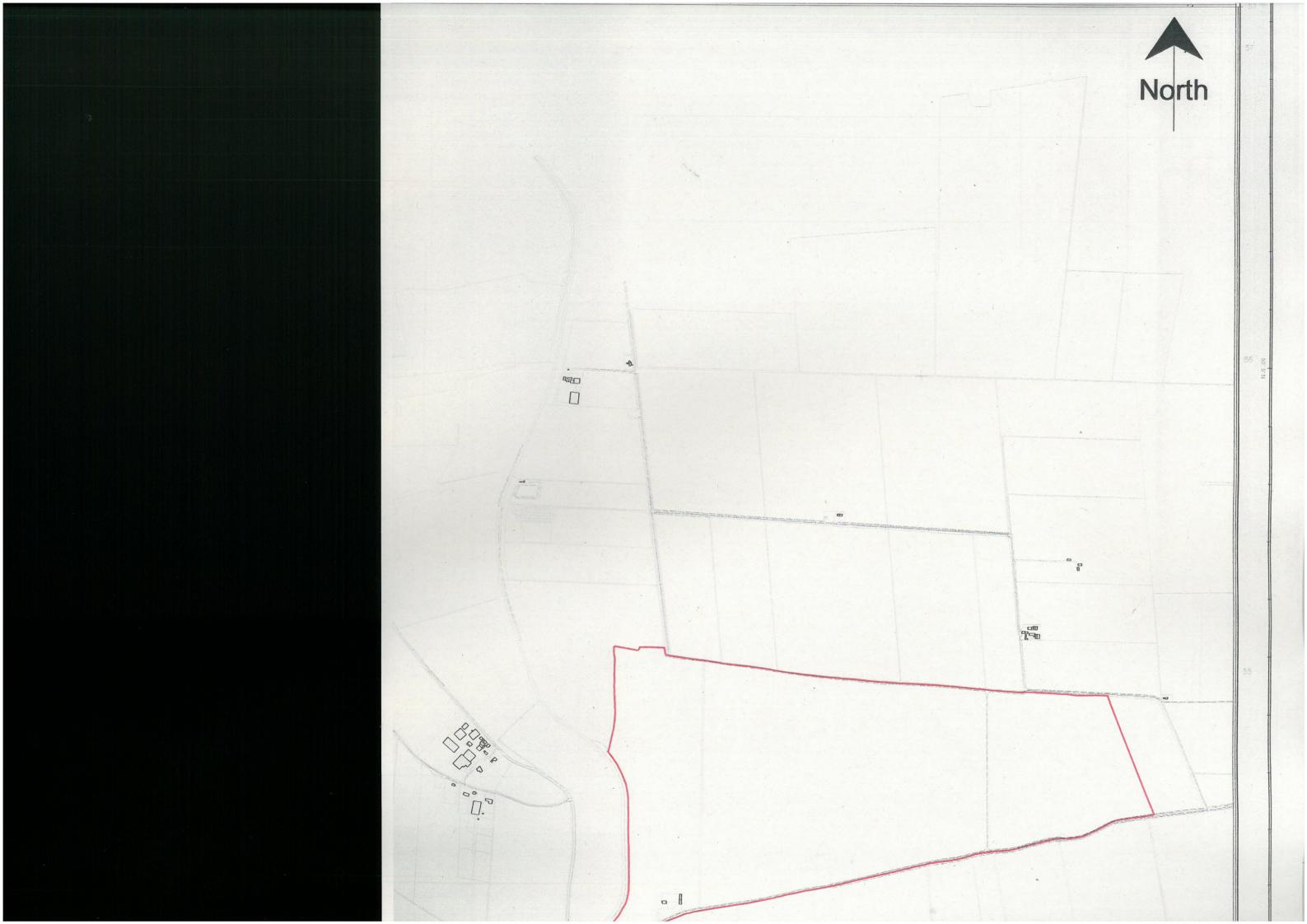
The information that you provide will be used by the appropriate authority in its duties to process applications to deposit statements, maps and declarations under section 31(6) the Highways Act 1980 and statements under section 15A(1) of the Commons Act 2006. The information you provide will also be used by the appropriate authority in its duty to update the registers in which details of such deposits are recorded under the Dedicated Highways (Registers under Section 31A of the Highways Act 1980) (England) Regulations 2007 and the Commons (Registration of Town or Village Greens) and Dedicated Highways (Landowner Statements and Declarations) (England) Regulations 2013.

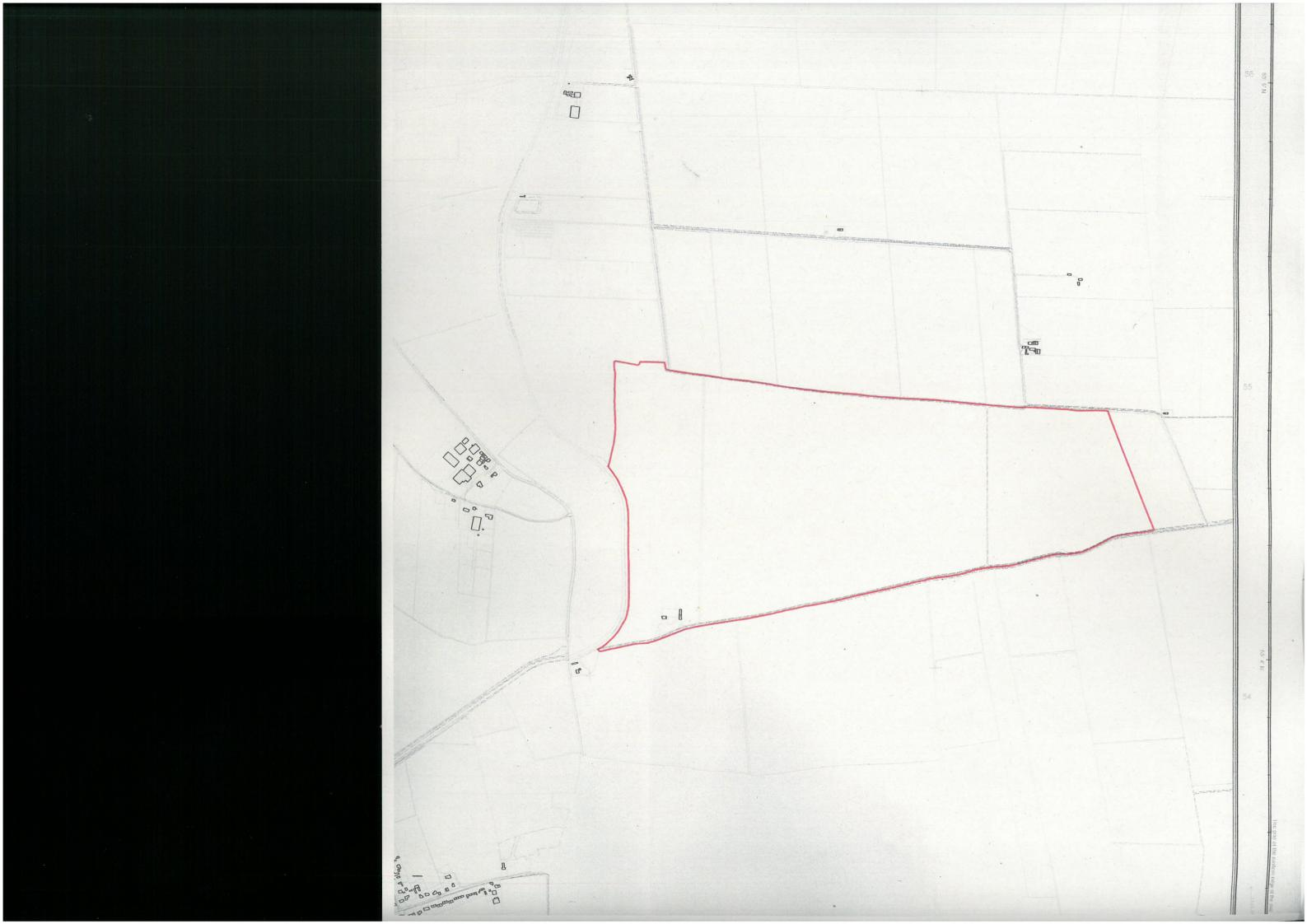
The appropriate authority is required by the legislation above to maintain a register which holds information provided in this form, which can be inspected online or in person by members of the public on request. It may also be required to release information, including personal data and commercial information, on request under the Environmental Information Regulations 2004 or the Freedom of Information Act 2000. However, the appropriate authority will not permit any unwarranted breach of confidentiality nor will they act in contravention of their obligations under the Data Protection Act 1998.











10. 'Appropriate authority' means (a) in relation to a map or statement deposited or declaration lodged under section 31(6) of that Act, an appropriate council (as defined in section 31(7) of the Highways Act 1980); and (b) in relation to a statement and map deposited under section 15A(1) of the 2006 Act, a commons registration authority (defined in section 4 of the Commons Act 2006 and section 2 of the Commons Registration Act 1965). In practice, the appropriate council and commons registration authority will usually be the same body.

## PART A: Information relating to the applicant and land to which the application relates

(all applicants must complete this Part)	
1. Name of appropriate authority to which the application is addressed: Lincolnshire County Council	
2. Name and full address (including postcode) of applicant: Robin James Brown Portland Estate Office Cavendish House Welbeck Worksop Nottinghamshire S80 3LL	
3. Status of applicant (tick relevant box or boxes):	
I am  (a)	
4. Insert description of the land(s) to which the application relates (including full address and postcoc Land in the parishes of Sibsey, Frithville, Stickney and New Leake.	le):
5. Ordnance Survey six-figure grid reference(s) of a point within the area of land(s) to which the application relates (if known): NGR 533290, 353328.	
6. This deposit comprises the following highways declaration Part C:	
PART B: Statement under section 31(6) of the Highways Act 1980	
[I am/[insert name of owner] is] the owner of the land described in paragraph 4 of Part A of this form shown [insert colouring] on the map accompanying this statement.  (delete wording in square brackets as appropriate and/or insert information as required)	<del>and</del>
[Ways shown [insert colouring] on the accompanying map are byways open to all traffic.] [Ways shown [insert colouring] on the accompanying map are restricted byways.] [Ways shown [insert colouring] on the accompanying map are public bridleways.] [Ways shown [insert colouring] on the accompanying map are public footpaths.]	
No [other] ways over the land shown [insert colouring] on the accompanying map have been dedicate	ed as

(delete wording in square brackets as appropriate and/or insert information as required)

### PART C: Declaration under section 31(6) of the Highways Act 1980

- 1. The Harley Foundation is the owner of the land described in paragraph 4 of Part A of this form and shown edged red on the map lodged with Lincolnshire County Council on 20th July 2018.
- 2. On the 20th day of July 2018 I deposited with Lincolnshire County Council, being the appropriate council, a statement accompanied by a map showing The Harley Foundation property edged red which stated that:

no ways had been dedicated as highways over The Harley Foundation property.

- [3. On the [insert day] day of [insert month, year] [I/my/[insert name of owner's] predecessor in title [insert name]] deposited with [insert name] Council, being the appropriate council, a declaration dated [insert day, month, year], stating that no additional ways [other than those marked in the appropriate colour on the map accompanying that declaration] had been dedicated as [byways open to all traffic] [restricted byways] [bridleways] [footpaths] since the deposit of the statement referred to in paragraph 2 above.] (delete if not applicable and delete wording in square brackets as appropriate and/or insert information as required)
- 4. No additional ways have been dedicated over the land edged red on the map referenced in paragraph 1 above since the statement dated 19th July 2018 referred to in paragraph 2 above and at the present time The Harley Foundation has no intention of dedicating any more public rights of way over the property.

### PART D: Statement under section 15A(1) of the Commons Act 2006

[I am/[insert name of owner] is] the owner of the land described in paragraph 4 of Part A of this form and shown [insert colouring] on the map [accompanying this statement/deposited with [insert name] Council on [insert day, month, year]].

[I/[insert name of owner]] [wish/wishes] to bring to an end any period during which persons may have indulged as of right in lawful sports and pastimes on the whole or any part of the land shown [insert colouring] on the [accompanying map/map referenced above].

(delete wording in square brackets as appropriate and/or insert information as required)

### PART E: Additional information relevant to the application (insert any additional information relevant to the application)

## PART F: Statement of Truth (all applicants must complete this Part)

WARNING: If you dishonestly enter information or make a statement that you know is, or might be, untrue or misleading, and intend by doing so to make a gain for yourself or another person, or to cause loss or the risk of loss to another person, you may commit the offence of fraud under section 1 of the Fraud Act 2006, the maximum penalty for which is 10 years' imprisonment or an unlimited fine, or both.

#### I BELIEVE THAT THE FACTS AND MATTERS CONTAINED IN THIS FORM ARE TRUE

Signature (of the person making the statement of truth):

Print full name: Robin James Brown

Date: 23/07/2018

You should keep a copy of the completed form

### Data Protection Act 1998 - Fair Processing Notice

The purpose of this Fair Processing Notice is to inform you of the use that will be made of your personal data, as required by the Data Protection Act 1998.

The appropriate authority (see explanation of definition in above guidance notes) in England is the data controller in respect of any personal data that you provide when you complete this form.

The information that you provide will be used by the appropriate authority in its duties to process applications to deposit statements, maps and declarations under section 31(6) the Highways Act 1980 and statements under section 15A(1) of the Commons Act 2006. The information you provide will also be used by the appropriate authority in its duty to update the registers in which details of such deposits are recorded under the Dedicated Highways (Registers under Section 31A of the Highways Act 1980) (England) Regulations 2007 and the Commons (Registration of Town or Village Greens) and Dedicated Highways (Landowner Statements and Declarations) (England) Regulations 2013.

The appropriate authority is required by the legislation above to maintain a register which holds information provided in this form, which can be inspected online or in person by members of the public on request. It may also be required to release information, including personal data and commercial information, on request under the Environmental Information Regulations 2004 or the Freedom of Information Act 2000. However, the appropriate authority will not permit any unwarranted breach of confidentiality nor will they act in contravention of their obligations under the Data Protection Act 1998.