

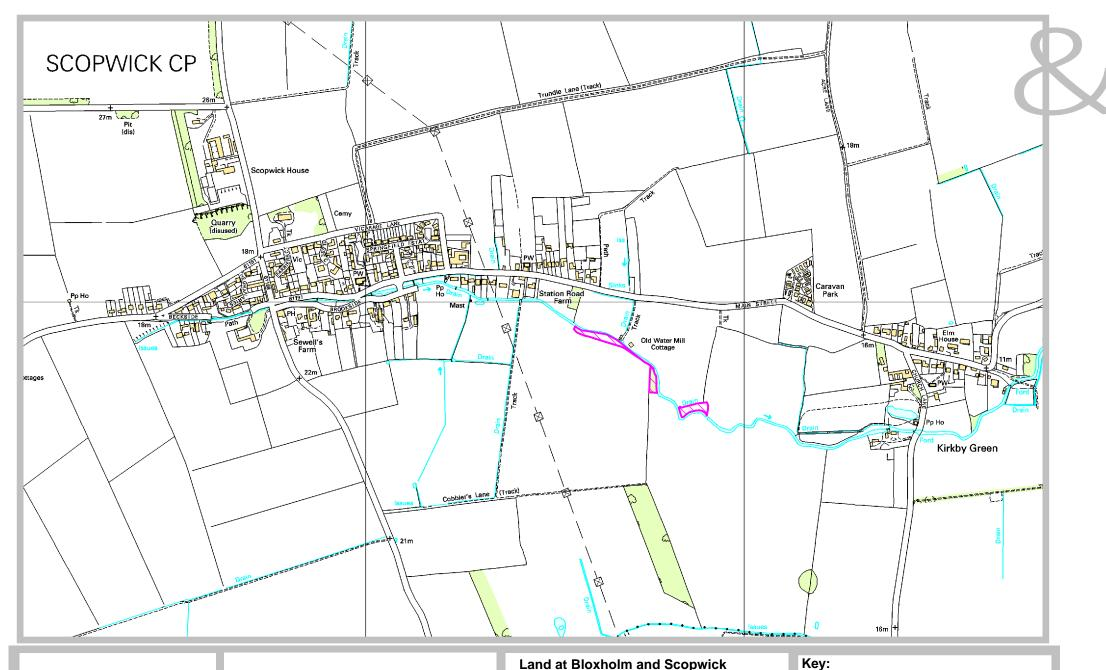
Parish:	Ashby de la Launde with Bloxholm, Scopwick
Title:	Land at Bloxholm and Scopwick
Reference number:	CA/7/1/386

DEPOSIT OF MAP AND STATEMENT AND STATUTORY DECLARATION(S) UNDER HIGHWAYS ACT 1980, SECTION 31(6) AND COMMONS ACT 2006, SECTION 15A(1)

Geographic Location	
Grid Reference:	TF076579, TF078577, TF065536
Address and postcode of buildings on the deposited land	
District	North Kesteven
Nearest city or town	Sleaford
Highways Act 1980, Section 31(6) deposits	
Date of deposit of map and statement	11.11.2013
Depositor's name and address	Mr E M Wilkinson, Home Farm, Ashby de la Launde, Lincoln, LN4 3JG
Date of deposit of declaration, name and address of depositor	NO DECLARATION HAS BEEN DEPOSITED
Date deposit expires:	10.11.2033
Commons Act 2006, Section 15A(1)	
Date of deposit of map and statement, name and address of depositor	(1) 11.11.2013: Mr E M Wilkinson, Home Farm, Ashby de la Launde, Lincoln, LN4 3JG [combined deposit]
COUNTY COUNCIL'S CONTACT DETAILS	
Officer and Section:	Definitive Map Officer, Public Rights of Way and Countryside Access
Address:	Lincolnshire County Council, Communities, 4 th Floor, City Hall, Lincoln, LN1 1DN
Telephone:	01522 782070
Email:	countryside_access@lincolnshire.gov.uk

REGISTER OF DEPOSITS

The County Council is required by law to keep a register of maps and statements and declarations deposited under Section 31(6) of the Highways Act 1980 and Section 15A(1) of the Commons Act 2006 available for public inspection on its website and in a paper copy format together with the deposited documents. Details including names, addresses and the location of land relating to a deposit which may be considered to be personal information are therefore in the public domain. This requirement overrides any entitlement a depositor may otherwise have under the Data Protection Act 1998 to prevent publication of such information. The paper copy of the register together with the deposited documents can be viewed by appointment during normal office hours (9:00am to 4:30pm, Monday to Friday) at the County Council's Public Rights of Way and Countryside Section at the above address.



Lincolnshire COUNTY COUNCIL

Rights of Way & Countryside Access RA Wills, Executive Director for Communities City Hall, Orchard Street, Lincoln LN1 1DN

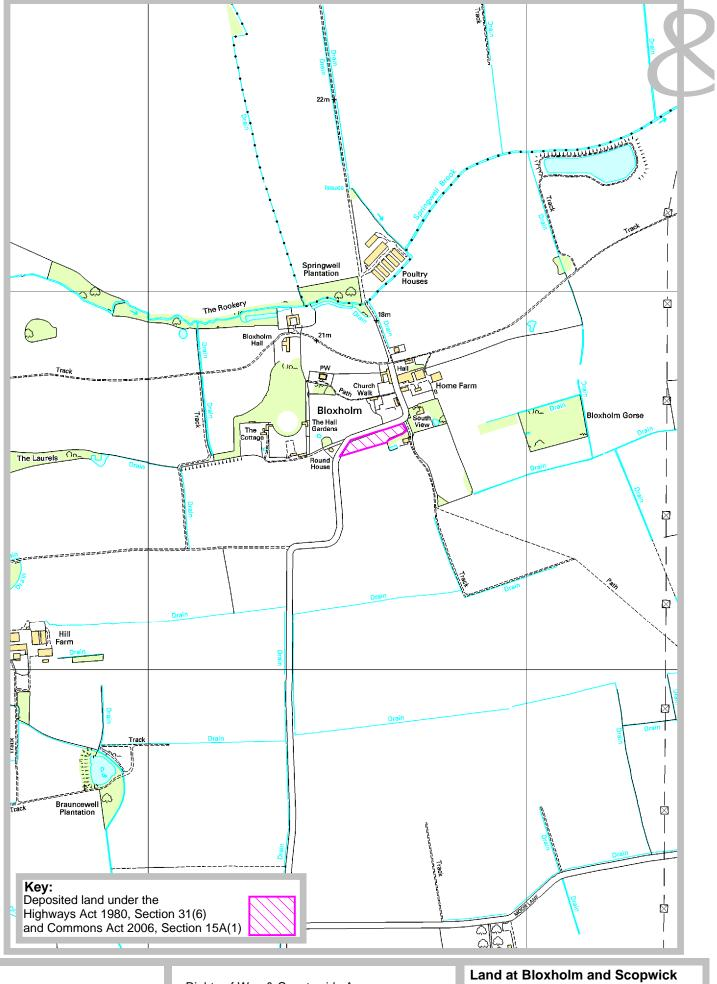
Land at Bloxholm and Scopwick

Ref: CA/7/1/386 Grid Ref: TF076579, TF078577 Scale: approx. 1:10,000

Deposited land under the Highways Act 1980, Section 31(6) and Commons Act 2006, Section 15A(1)



NB This plan only shows the extent of the land covered by the deposit. Reproduced from Ordnance Survey with the permission of the Controller of HMSO © Crown Copyright. Licence number 100025370.



Lincolnshire

Rights of Way & Countryside Access RA Wills, Executive Director for Communities City Hall, Orchard Street, Lincoln LN1 1DN

Ref: CA/7/1/386 Grid Ref: TF065536 Scale: approx. 1:10,000

NB This plan only shows the extent of the land covered by the deposit. Reproduced from Ordnance Survey with the permission of the Controller of HMSO @ Crown Copyright. Licence number 100025370.

9. An application must be accompanied by the requisite fee – please ask the appropriate authority for details.

10. 'Appropriate authority' means (a) in relation to a map or statement deposited or declaration lodged under section 31(6) of that Act, an appropriate council (as defined in section 31(7) of the Highways Act 1980); and (b) in relation to a statement and map deposited under section 15A(1) of the 2006 Act, a commons registration authority (defined in section 4 of the Commons Act 2006 and section 2 of the Commons Registration Act 1965). In practice, the appropriate council and commons registration authority will usually be the same body.

PART A: Information relating to the applicant and land to which the application relates (all applicants must complete this Part)

1. Name of appropriate authority to which the application is addressed:

Lincolnshire County Council

2. Name and full address (including postcode) of applicant:

Eric Michael Wilkinson Home Farm Ashby de la Launde Lincoln LN4 3JG

3. Status of applicant (tick relevant box or boxes):

l am (a)

the owner(s) of the land(s) described in paragraph 4.

(b) making this application and the statements/declarations it contains on behalf of [*insert name of owner*] who is the owner of the land(s) described in paragraph 4 and in my capacity as [*insert details*].

4. Insert description of the land(s) to which the application relates (including full address and postcode):

Land at Bloxholm and Scopwick in the Parishes of Ashby de la Launde with Bloxholm and Scopwick, Lincolnshire, LN4

5. Ordnance Survey six-figure grid reference(s) of a point within the area of land(s) to which the application relates (if known):

Not known

6. This deposit comprises the following statement(s) and/or declarations (delete Parts B, C, or D where not applicable):

Part B and D (Part C deleted)

PART B: Statement under section 31(6) of the Highways Act 1980

I am the owner of the land described in paragraph 4 of Part A of this form and shown edged in red on the maps titled "Map 1 of 2: Scopwick" and "Map 2 of 2: Bloxholm" accompanying this statement.

No ways over the land shown on the accompanying maps have been dedicated as highways.

PART D: Statement under section 15A(1) of the Commons Act 2006

I am the owner of the land described in paragraph 4 of Part A of this form and shown edged in red on the maps titled "Map 1 of 2: Scopwick" and "Map 2 of 2: Bloxholm" accompanying this statement.

I wish to bring to an end any period during which persons may have indulged as of right in lawful sports and pastimes on the whole or any part of the land shown edged in red on the accompanying maps.

PART E: Additional information relevant to the application (insert any additional information relevant to the application)

PART F: Statement of Truth (all applicants must complete this Part)

WARNING: If you dishonestly enter information or make a statement that you know is, or might be, untrue or misleading, and intend by doing so to make a gain for yourself or another person, or to cause loss or the risk of loss to another person, you may commit the offence of fraud under section 1 of the Fraud Act 2006, the maximum penalty for which is 10 years' imprisonment or an unlimited fine, or both.

I BELIEVE THAT THE FACTS AND MATTERS CONTAINED IN THIS FORM ARE TRUE

ement of truth):

Print full name: Eric Michael Wilkinson

Date: 08/11/2013

You should keep a copy of the completed form

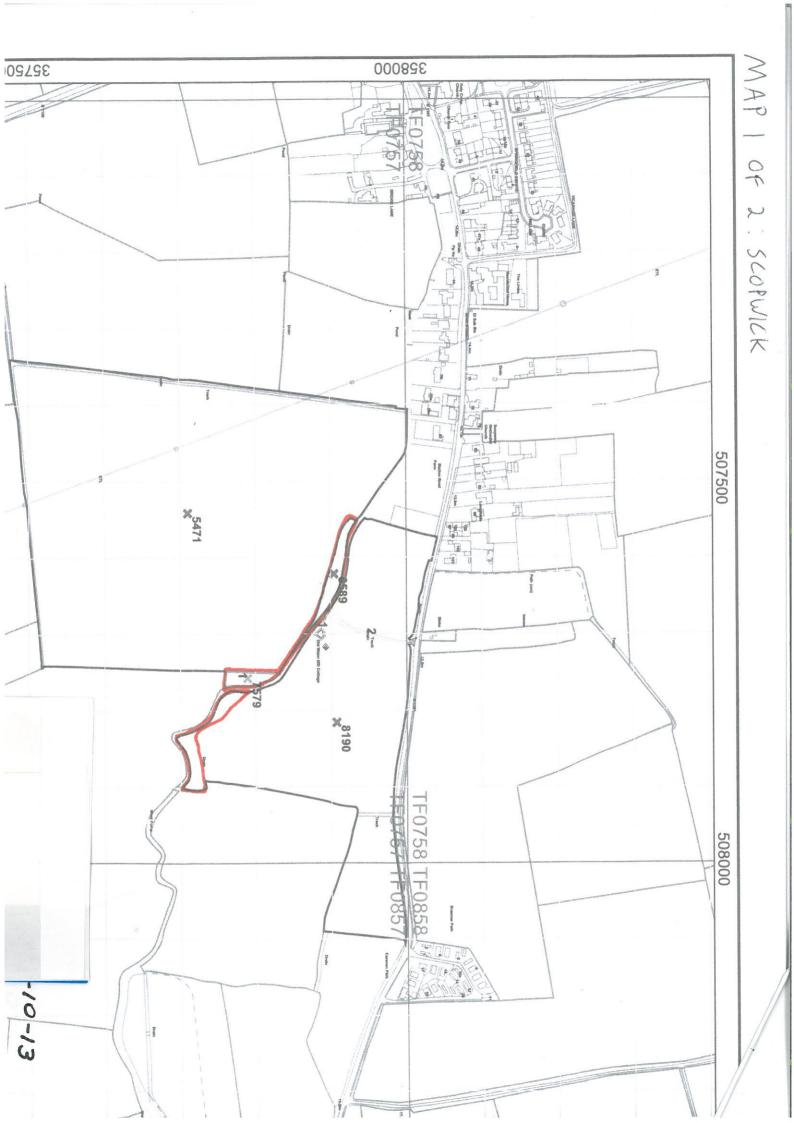
Data Protection Act 1998 – Fair Processing Notice

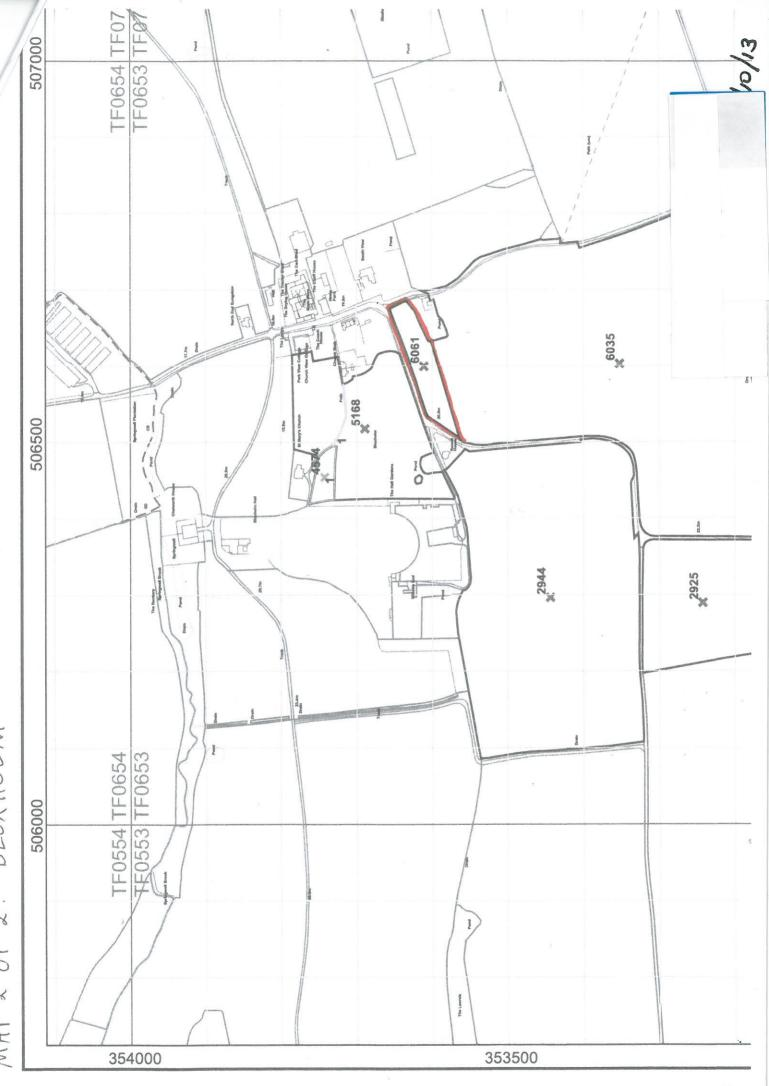
The purpose of this Fair Processing Notice is to inform you of the use that will be made of your personal data, as required by the Data Protection Act 1998.

The appropriate authority (see explanation of definition in above guidance notes) in England is the data controller in respect of any personal data that you provide when you complete this form.

The information that you provide will be used by the appropriate authority in its duties to process applications to deposit statements, maps and declarations under section 31(6) the Highways Act 1980 and statements under section 15A(1) of the Commons Act 2006. The information you provide will also be used by the appropriate authority in its duty to update the registers in which details of such deposits are recorded under the Dedicated Highways (Registers under Section 31A of the Highways Act 1980) (England) Regulations 2007 and the Commons (Registration of Town or Village Greens) and Dedicated Highways (Landowner Statements and Declarations) (England) Regulations 2013.

The appropriate authority is required by the legislation above to maintain a register which holds information provided in this form, which can be inspected online or in person by members of the public on request. It may also be required to release information, including personal data and commercial information, on request under the Environmental Information Regulations 2004 or the Freedom of Information Act 2000. However, the appropriate authority will not permit any unwarranted breach of confidentiality nor will they act in contravention of their obligations under the Data Protection Act 1998.





MAP 2 OF 2: BLUXITULIVI