

Parish:	Benniworth, Burgh on Bain, Market Stainton
Title:	Land at Benniworth Grange Farm, Benniworth Glebe, The Westings, The Thoroughfare & Market Stainton Grange Farm

Reference number: CA/7/1/421

HIGHWAYS ACT 1980, SECTION 31 (6) – DEPOSITED MAPS, HIGHWAYS STATEMENT AND **HIGHWAYS DECLARATIONS**

Date of deposit of map 22.09.2015 and highways statement

Mr R G Needham & Mr T R Needham, Benniworth Grange Farms, The **Depositor's name and** address Grange, Market Rasen, LN8 6JS (1) 07.10.2015: Mr R G Needham & Mr T R Needham, Benniworth Grange Dates of deposit of highways declarations Farms, The Grange, Market Rasen, LN8 6JS

Date deposit expires: 06.10.2035

COMMONS ACT 2006, SECTION 15A (1) – DEPOSITED MAPS AND LANDOWNER **STATEMENTS**

and landowner statements. and names and addresses of depositors

addresses of depositors

and names and

Dates of deposit of maps (1) 22.09.2015: Mr R G Needham & Mr T R Needham, Benniworth Grange Farms, The Grange, Market Rasen, LN8 6JS [combined deposit]

GEOGRAPHIC LOCATION

Grid Reference: TF205 864, TF215 803

Address and postcode Benniworth Grange, Grange Cottage & White House, Benniworth, Market of buildings on the Rasen, LN8 6JS; Market Stainton Grange, Market Stainton, Market Rasen, LN8 5LJ deposited land

District East Lindsey

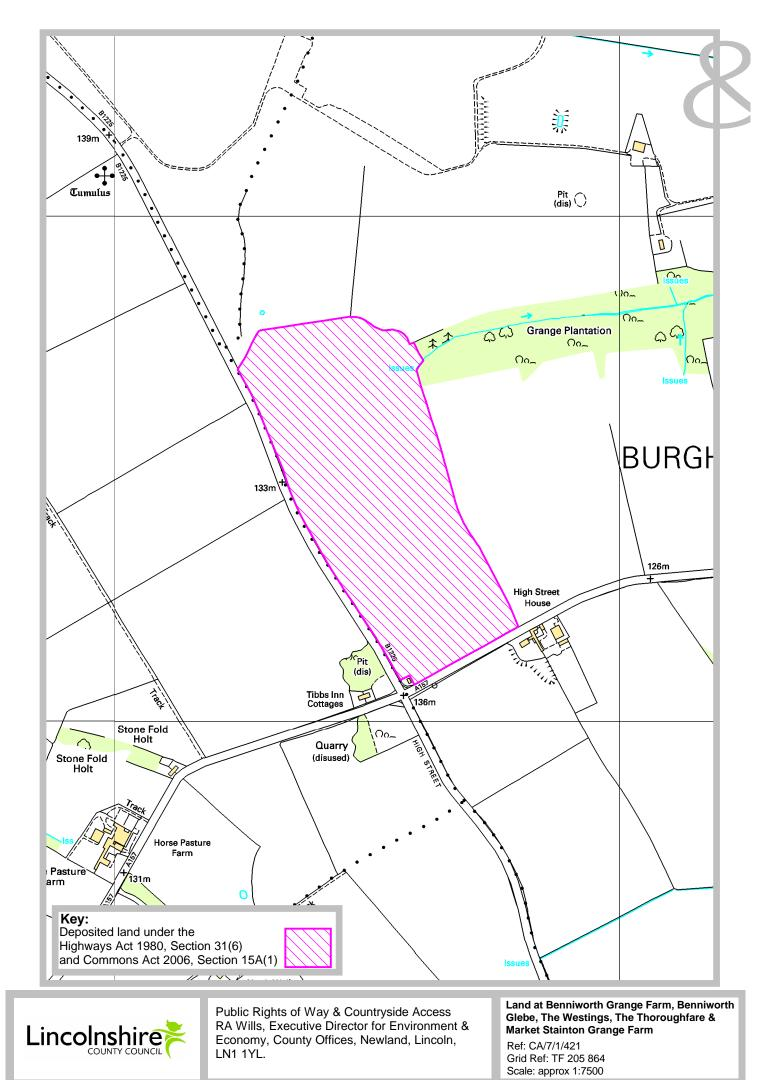
Nearest city or town Louth

ENQUIRIES ABOUT THE REGISTER OR DEPOSITS

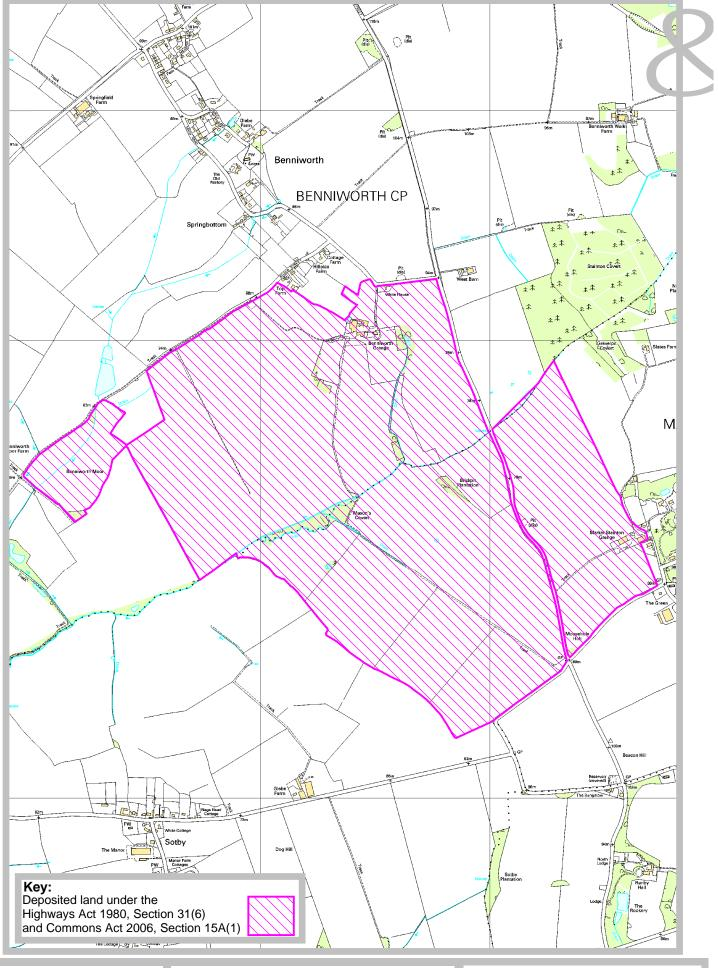
Enquiries concerning the register or the deposits lodged with the County Council should be made to the Definitive Map Officer at Lincolnshire County Council's Public Rights of Way & Countryside Access Section by email to countryside_access@lincolnshire.gov.uk or by telephone on 01522 782070.

INFORMATION ABOUT THE REGISTER OF DEPOSITS

The County Council is required by law to keep and maintain a register of highways statements and highways declarations deposited under section 31 (6) of the Highways Act 1980 and landowner statements deposited under section 15A (1) of the Commons Act 2006 available for public inspection on its website and in a paper copy format, together with copies of the deposited documents. Details, including names, addresses and the location of land relating to an application, which may be considered to be personal information, will therefore be in the public domain. This requirement overrides any entitlement a depositor and landowner may otherwise have under the Data Protection Act 1998 to prevent the publication of such information.



NB This plan only shows the extent of the land covered by the deposit. Reproduced from Ordnance Survey with the permission of the Controller of HMSO @ Crown Copyright. Licence number 100025370.





Public Rights of Way & Countryside Access RA Wills, Executive Director for Environment & Economy, County Offices, Newland, Lincoln, LN1 1YL. Land at Benniworth Grange Farm, Benniworth Glebe, The Westings, The Thoroughfare & Market Stainton Grange Farm Ref: CA/7/1/421 Grid Ref: TF 215 803 Scale: approx 1:16,500

PART A: Information relating to the applicant and land to which the application relates (all applicants must complete this Part)

- 1. Name of appropriate authority to which the application is addressed: Lincolnshire County Council
- 2. Name and full address (including postcode) of applicant: Richard Gilbert Needham of Benniworth Grange Farms, The Grange, Market Rasen, Lincolnshire LN8 6JS
- 3. Status of applicant (tick relevant box or boxes):

I am

(a) \checkmark the owner of the land(s) described in paragraph 4.

(b) making this application and the statements/declarations it contains on behalf of [*insert name of owner*] who is the owner of the land(s) described in paragraph 4 and in my capacity as [*insert details*].

4. Insert description of the land(s) to which the application relates (including full address and postcode): Benniworth Grange Farm; Benniworth Glebe; The Westings; The Thoroughfare; and Grange Farm, Market Stainton

5. Ordnance Survey six-figure grid reference(s) of a point within the area of land(s) to which the application relates (if known):

6. This deposit comprises the following statement(s) and/or declarations: Parts B and D

PART B: Statement under section 31(6) of the Highways Act 1980

I am the owner of the land described in paragraph 4 of Part A of this form and shown red on the map accompanying this statement.

No ways over the land shown red on the accompanying map have been dedicated as highways.

PART D: Statement under section 15A(1) of the Commons Act 2006

I am the owner of the land described in paragraph 4 of Part A of this form and shown red on the map accompanying this statement.

I wish to bring to an end any period during which persons may have indulged as of right in lawful sports and pastimes on the whole or any part of the land shown red on the accompanying map.

PART E: Additional information relevant to the application (insert any additional information relevant to the application)

PART F: Statement of Truth (all applicants must complete this Part)

WARNING: If you dishonestly enter information or make a statement that you know is, or might be, untrue or misleading, and intend by doing so to make a gain for yourself or another person, or to cause loss or the risk of loss to another person, you may commit the offence of fraud under section 1 of the Fraud Act 2006, the maximum penalty for which is 10 years' imprisonment or an unlimited fine, or both.

I BELIEVE THAT THE FACTS AND MATTERS CONTAINED IN THIS FORM ARE TRUE

Signature (of the person making the statement of truth):

Print full name: Richard Gilbert Needham

Date: 2156 September 2015.

You should keep a copy of the completed form

Data Protection Act 1998 - Fair Processing Notice

The purpose of this Fair Processing Notice is to inform you of the use that will be made of your personal data, as required by the Data Protection Act 1998.

The appropriate authority (see explanation of definition in above guidance notes) in England is the data controller in respect of any personal data that you provide when you complete this form.

The information that you provide will be used by the appropriate authority in its duties to process applications to deposit statements, maps and declarations under section 31(6) the Highways Act 1980 and statements under section 15A(1) of the Commons Act 2006. The information you provide will also be used by the appropriate authority in its duty to update the registers in which details of such deposits are recorded under the Dedicated Highways (Registers under Section 31A of the Highways Act 1980) (England) Regulations 2007 and the Commons (Registration of Town or Village Greens) and Dedicated Highways (Landowner Statements and Declarations) (England) Regulations 2013.

PART A: Information relating to the applicant and land to which the application relates *(all applicants must complete this Part)*

- 1. Name of appropriate authority to which the application is addressed: Lincolnshire County Council
- 2. Name and full address (including postcode) of applicant: Timothy Richard Needham of Benniworth Grange Farms, The Grange, Market Rasen, Lincolnshire LN8 6JS

3. Status of applicant (tick relevant box or boxes):

I am
(a) I the owner of the land(s) described in paragraph 4.
(b) making this application and the statements/declarations it contains on behalf of [*insert name*]

of owner] who is the owner of the land(s) described in paragraph 4 and in my capacity as [insert details].

4. Insert description of the land(s) to which the application relates (including full address and postcode): Benniworth Grange Farm; Benniworth Glebe; The Westings; The Thoroughfare; and Grange Farm, Market Stainton

5. Ordnance Survey six-figure grid reference(s) of a point within the area of land(s) to which the application relates (if known):

6. This deposit comprises the following statement(s) and/or declarations: Parts B and D

PART B: Statement under section 31(6) of the Highways Act 1980

I am the owner of the land described in paragraph 4 of Part A of this form and shown red on the map accompanying this statement.

No ways over the land shown red on the accompanying map have been dedicated as highways.

PART D: Statement under section 15A(1) of the Commons Act 2006

I am the owner of the land described in paragraph 4 of Part A of this form and shown red on the map accompanying this statement.

I wish to bring to an end any period during which persons may have indulged as of right in lawful sports and pastimes on the whole or any part of the land shown red on the accompanying map.

PART E: Additional information relevant to the application *(insert any additional information relevant to the application)*

PART F: Statement of Truth (all applicants must complete this Part)

WARNING: If you dishonestly enter information or make a statement that you know is, or might be, untrue or misleading, and intend by doing so to make a gain for yourself or another person, or to cause loss or the risk of loss to another person, you may commit the offence of fraud under section 1 of the Fraud Act 2006, the maximum penalty for which is 10 years' imprisonment or an unlimited fine, or both.

I BELIEVE THAT THE FACTS AND MATTERS CONTAINED IN THIS FORM ARE TRUE

Signature (of the person making the statement of truth):

Print full name: Timothy Richard Needham

Date: 21st Deptember 2015

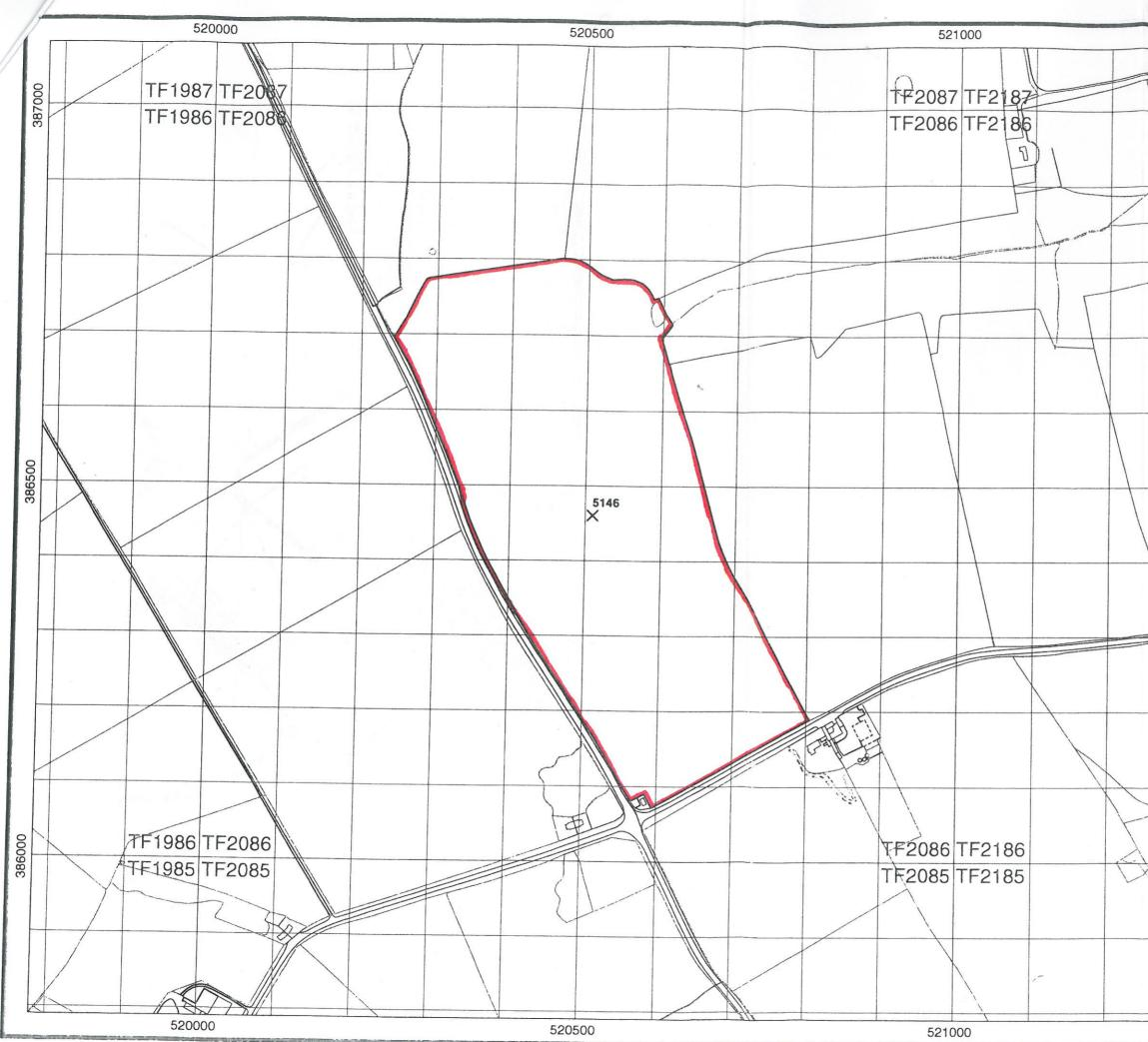
You should keep a copy of the completed form

Data Protection Act 1998 - Fair Processing Notice

The purpose of this Fair Processing Notice is to inform you of the use that will be made of your personal data, as required by the Data Protection Act 1998.

The appropriate authority (see explanation of definition in above guidance notes) in England is the data controller in respect of any personal data that you provide when you complete this form.

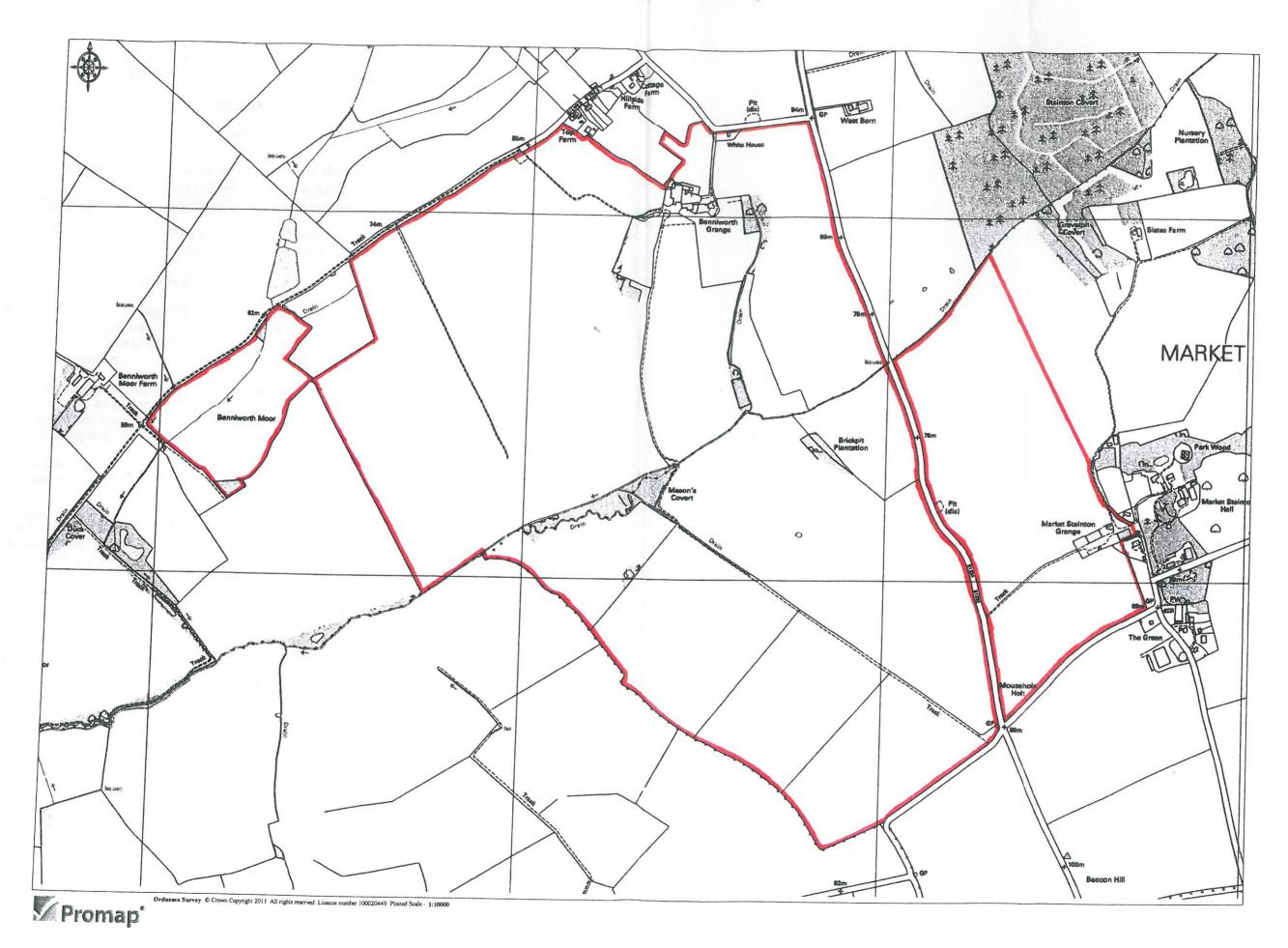
The information that you provide will be used by the appropriate authority in its duties to process applications to deposit statements, maps and declarations under section 31(6) the Highways Act 1980 and statements under section 15A(1) of the Commons Act 2006. The information you provide will also be used by the appropriate authority in its duty to update the registers in which details of such deposits are recorded under the Dedicated Highways (Registers under Section 31A of the Highways Act 1980) (England) Regulations 2007 and the Commons (Registration of Town or Village Greens) and Dedicated Highways (Landowner Statements and Declarations) (England) Regulations 2013.



Please return this sheet to us if you want to make any changes to the parcels shown on it.

S21500 Product pyments agency Product pyments					1 of	2				
Rural Land Register (RLR) Map SBI - 106343214 RLR/DRRO09 Map 2/7 SBI - 106343214 RLR/DRRO09 Map 2/7 Legends Your RLR Parcel(s) SPS Permanent Ineligible Features Adjacent Parcel Boundary Adjacent Parcel Boundary Sheet ID Parcel ID Total Area SPS Recorded Region English Region Sheet ID Parcel ID Total Area SPS Recorded Region English Region TF2086 5146 2122 21.22 N Map 2/7 Information Information Information Information Sheet ID Parcel ID Total Area SPS Recorded Region English Region Information TF2086 5146 2122 21.22 N Information Information Map 2/7 Information Information Information Information Information TF2086 5146 2122 21.22 N Information Information Map 2/7 Information Information Information Information Information Information Information Map 2/7 Information Information Information Information Information Ma				52	1500					
Your RLR Parcel(s) SPS Permanent Ineligible Features Adjacent Parcel Boundary Adjacent Parcel Boundary RLR Information Sheet ID Parcel ID TF2086 5146 21.22 21.22 N Image: Sign Action of Control Action of Machine Survey Licence number 100022851 Parceduced by permission of Control Action of Machine Survey Licence number 100022851 RLR/DRRO09 Date: 06/12/2009	1	Rural Land Register (RLR) Map SBI - 106343214 RLR/DRR009								
SPS Permanent Ineligible Features Adjacent Parcel Boundary Neet ID Parcel ID Tf2086 5146 21.22 21.22 N TF2086 5146 21.22 21.22 N Image: Spice of the second	1									
Marking Unconfirmed Boundary RLR Information Figliphe Area (ha) Engliph Sheet ID Parcel ID Total Area SPS Recorded Engliph TF2086 5146 21.22 21.22 N Image: Comparison of Comp	_		SF							
RLR Information Sheet ID Parcel ID Total Area (ha) SPS Recorded Eligible Area (ha) English Region TF2086 5146 21.22 21.22 N Image: Ima										
(ha) Eligible Area (ha) Region TF2086 5146 21.22 21.22 N Image: Construction of the structure of the struc						ry				
Image: Second status Image: Second status <t< td=""><td></td><td>Sheet ID</td><td>Parcel ID</td><td></td><td></td><td></td><td></td></t<>		Sheet ID	Parcel ID							
Image: Second states Image: Second states <t< td=""><td>-</td><td>TF2086</td><td>5146</td><td>21.22</td><td>21.22</td><td>N</td><td></td></t<>	-	TF2086	5146	21.22	21.22	N				
Image: Second states Image: Second states <t< td=""><td></td><td></td><td></td><td></td><td></td><td></td><td></td></t<>										
Image: Second states Image: Second states <t< td=""><td></td><td></td><td></td><td></td><td></td><td></td><td></td></t<>										
Image: Second states Image: Second states <t< td=""><td></td><td></td><td></td><td></td><td></td><td></td><td></td></t<>										
Image: Second states Image: Second states <t< td=""><td></td><td></td><td></td><td></td><td></td><td></td><td></td></t<>										
Image: Second states Image: Second states <t< td=""><td>ł</td><td></td><td></td><td></td><td></td><td></td><td>0</td></t<>	ł						0			
Image: Second states Image: Second states <t< td=""><td>ŀ</td><td></td><td></td><td>_</td><td></td><td></td><td>3650</td></t<>	ŀ			_			3650			
Image: Scale 1:5000 Som Ordenance Survey on behalf of HMSO. Crown copyright and database right 2008. All rights reserved. Ordenance Survey Licence number 100022861	ļ						ŝ			
Image: Scale 1:5000 Som Ordenance Survey on behalf of HMSO. Crown copyright and database right 2008. All rights reserved. Ordenance Survey Licence number 100022861	ł									
Reproduced by permission of Ordnance Survey on behalf of HMSO. © Crown copyright and database right 2008. All rights reserved. Ordnance Survey Licence number 100022861 RLR/DRRO09 Date: 06/12/2009	$\left\{ \right\}$				8					
Reproduced by permission of Ordnance Survey on behalf of HMSO. © Crown copyright and database right 2008. All rights reserved. Ordnance Survey Licence number 100022861 RLR/DRRO09 Date: 06/12/2009						_				
Reproduced by permission of Ordnance Survey on behalf of HMSO. © Crown copyright and database right 2008. All rights reserved. Ordnance Survey Licence number 100022861 RLR/DRRO09 Date: 06/12/2009	ŀ									
Reproduced by permission of Ordnance Survey on behalf of HMSO. © Crown copyright and database right 2008. All rights reserved. Ordnance Survey Licence number 100022861 RLR/DRRO09 Date: 06/12/2009	╞									
Reproduced by permission of Ordnance Survey on behalf of HMSO. © Crown copyright and database right 2008. All rights reserved. Ordnance Survey Licence number 100022861 RLR/DRRO09 Date: 06/12/2009	ŀ									
Reproduced by permission of Ordnance Survey on behalf of HMSO. © Crown copyright and database right 2008. All rights reserved. Ordnance Survey Licence number 100022861 RLR/DRRO09 Date: 06/12/2009	ŀ									
Reproduced by permission of Ordnance Survey on behalf of HMSO. © Crown copyright and database right 2008. All rights reserved. Ordnance Survey Licence number 100022861 RLR/DRRO09 Date: 06/12/2009	┝									
Reproduced by permission of Ordnance Survey on behalf of HMSO. © Crown copyright and database right 2008. All rights reserved. Ordnance Survey Licence number 100022861 RLR/DRRO09 Date: 06/12/2009										
Reproduced by permission of Ordnance Survey on behalf of HMSO. © Crown copyright and database right 2008. All rights reserved. Ordnance Survey Licence number 100022861 RLR/DRRO09 Date: 06/12/2009	ŀ									
Reproduced by permission of Ordnance Survey on behalf of HMSO. © Crown copyright and database right 2008. All rights reserved. Ordnance Survey Licence number 100022861 RLR/DRRO09 Date: 06/12/2009	$\left \right $									
Reproduced by permission of Ordnance Survey on behalf of HMSO. © Crown copyright and database right 2008. All rights reserved. Ordnance Survey Licence number 100022861 RLR/DRRO09 Date: 06/12/2009										
Reproduced by permission of Ordnance Survey on behalf of HMSO. © Crown copyright and database right 2008. All rights reserved. Ordnance Survey Licence number 100022861 RLR/DRRO09 Date: 06/12/2009										
© Crown copyright and database right 2008. All rights reserved. Ordnance Survey Licence number 100022861 RLR/DRRO09 Date: 06/12/2009		Scale 1:5000								
		Crown copyright and database right 2008. All rights reserved.								
521500	RLR/DRR009 Date: 06/12/2009									
AND INCOMENTATION OF A DATA OF	-			521	500					

Benniworth Grange Farms



2 of 2

PART A: Information relating to the applicant and land to which the application relates (all applicants must complete this Part)

- 1. Name of appropriate authority to which the application is addressed: Lincolnshire County Council
- 2. Name and full address (including postcode) of applicant: Richard Gilbert Needham of Benniworth Grange Farms, The Grange, Market Rasen, Lincolnshire LN8 6JS
- 3. Status of applicant (tick relevant box or boxes):

I am

(a) \checkmark the owner of the land(s) described in paragraph 4.

(b) making this application and the statements/declarations it contains on behalf of [*insert name of owner*] who is the owner of the land(s) described in paragraph 4 and in my capacity as [*insert details*].

4. Insert description of the land(s) to which the application relates (including full address and postcode): Benniworth Grange Farm; Benniworth Glebe; The Westings; The Thoroughfare; and Grange Farm, Market Stainton

5. Ordnance Survey six-figure grid reference(s) of a point within the area of land(s) to which the application relates (if known):

6. This deposit comprises the following statement(s) and/or declarations: Part C

PART C: Declaration under section 31(6) of the Highways Act 1980

1. I am the owner of the land described in paragraph 4 of Part A of this form and shown red on the map accompanying this declaration.

2. On the 22nd day of September 2015 I deposited with Lincolnshire County Council, being the appropriate council, a statement accompanied by a map showing my property red which stated that:

no ways had been dedicated as highways over my property.

3.

4. No additional ways have been dedicated over the land red on the map accompanying this declaration since the statement dated 21st September 2015 referred to in paragraph 2 above and at the present time I Richard Gilbert Needham have no intention of dedicating any more public rights of way over my property.

 PART E: Additional information relevant to the application (insert any additional information relevant to the application)

 PART F: Statement of Truth (all applicants must complete this Part)

 WARNING: If you dishonestly enter information or make a statement that you know is, or might be, untrue or misleading, and intend by doing so to make a gain for yourself or another person, or to cause loss or the risk of loss to another person, you may commit the offence of fraud under section 1 of the Fraud Act 2006, the maximum penalty for which is 10 years' imprisonment or an unlimited fine, or both.

 I BELIEVE THAT THE FACTS AND MATTERS CONTAINED IN THIS FORM ARE TRUE

 Signature (of the person making the statement of Print full name: Richard Gilbert Needham Date: & October 2015 You should keep a copy of the completed form

 Data Protection Act 1998 - Fair Processing Notice

The purpose of this Fair Processing Notice is to inform you of the use that will be made of your personal data, as required by the Data Protection Act 1998.

The appropriate authority (see explanation of definition in above guidance notes) in England is the data controller in respect of any personal data that you provide when you complete this form.

The information that you provide will be used by the appropriate authority in its duties to process applications to deposit statements, maps and declarations under section 31(6) the Highways Act 1980 and statements under section 15A(1) of the Commons Act 2006. The information you provide will also be used by the appropriate authority in its duty to update the registers in which details of such deposits are recorded under the Dedicated Highways (Registers under Section 31A of the Highways Act 1980) (England) Regulations 2007 and the Commons (Registration of Town or Village Greens) and Dedicated Highways (Landowner Statements and Declarations) (England) Regulations 2013.

PART A: Information relating to the applicant and land to which the application relates (all applicants must complete this Part)

- 1. Name of appropriate authority to which the application is addressed: Lincolnshire County Council
- 2. Name and full address (including postcode) of applicant: Timothy Richard Needham of Benniworth Grange Farms, The Grange, Market Rasen, Lincolnshire LN8 6JS
- 3. Status of applicant (tick relevant box or boxes):
- I am

(a) \checkmark the owner of the land(s) described in paragraph 4.

(b) making this application and the statements/declarations it contains on behalf of [*insert name of owner*] who is the owner of the land(s) described in paragraph 4 and in my capacity as [*insert details*].

4. Insert description of the land(s) to which the application relates (including full address and postcode): Benniworth Grange Farm; Benniworth Glebe; The Westings; The Thoroughfare; and Grange Farm, Market Stainton

5. Ordnance Survey six-figure grid reference(s) of a point within the area of land(s) to which the application relates (if known):

6. This deposit comprises the following statement(s) and/or declarations: Part C

PART C: Declaration under section 31(6) of the Highways Act 1980

1. I am the owner of the land described in paragraph 4 of Part A of this form and shown red on the map accompanying this declaration.

2. On the 22nd day of September 2015 I deposited with Lincolnshire Council, being the appropriate council, a statement accompanied by a map showing my property red which stated that:

no ways had been dedicated as highways over my property.

3.

4. No additional ways have been dedicated over the land red on the map accompanying this declaration since the statement dated 21st September 2015 referred to in paragraph 2 above and at the present time I Timothy Richard Needham have no intention of dedicating any more public rights of way over my property.

PART E: Additional information relevant to the application (insert any additional information relevant to the application)

PART F: Statement of Truth (all applicants must complete this Part)

WARNING: If you dishonestly enter information or make a statement that you know is, or might be, untrue or misleading, and intend by doing so to make a gain for yourself or another person, or to cause loss or the risk of loss to another person, you may commit the offence of fraud under section 1 of the Fraud Act 2006, the maximum penalty for which is 10 years' imprisonment or an unlimited fine, or both.

I BELIEVE THAT THE FACTS AND MATTERS CONTAINED IN THIS FORM ARE TRUE

Signature (of the person making the statement of truth):

Print full name: Timothy Richard Needham

Date: 6th October 2015

You should keep a copy of the completed form

Data Protection Act 1998 - Fair Processing Notice

The purpose of this Fair Processing Notice is to inform you of the use that will be made of your personal data, as required by the Data Protection Act 1998.

The appropriate authority (see explanation of definition in above guidance notes) in England is the data controller in respect of any personal data that you provide when you complete this form.

The information that you provide will be used by the appropriate authority in its duties to process applications to deposit statements, maps and declarations under section 31(6) the Highways Act 1980 and statements under section 15A(1) of the Commons Act 2006. The information you provide will also be used by the appropriate authority in its duty to update the registers in which details of such deposits are recorded under the Dedicated Highways (Registers under Section 31A of the Highways Act 1980) (England) Regulations 2007 and the Commons (Registration of Town or Village Greens) and Dedicated Highways (Landowner Statements and Declarations) (England) Regulations 2013.